## ST. TAMMANY PARISH COUNCIL

## **RESOLUTION**

RESOLUTION COUNCIL SERIES NO: C-3301

COUNCIL SPONSOR: GOULD/BRISTER PROVIDED BY: CAO

RESOLUTION TO **CONCUR/NOT CONCUR** WITH THE TOWN OF ABITA SPRINGS ANNEXATION AND REZONING OF 1.38 ACRES OF LAND MORE OR LESS, FROM PARISH HC-2 HIGHWAY COMMERCIAL DISTRICT TO TOWN OF ABITA SPRINGS C2 - COMMERCIAL (WITH LIMITS) DISTRICT, WHICH PROPERTY IS LOCATED LOTS 1 THROUGH 10 AND LOTS 19 THROUGH 28 OF ABITA SPRINGS TERRACE, PONCHITOLAWA SUBDIVISION, NO. 4 SOUTH 1/2 OF NORTH WEST 1/4 SECTION 7, TOWNSHIP-7-SOUTH, RANGE-12-E, GREENSBURG DISTRICT, ST TAMMANY PARISH, LOUISIANA. (WARD 4, DISTRICT 5)

WHEREAS, the Town of Abita Springs is contemplating annexation of 1.38 acres of land more or less, owned by Father's Property , LLC, which includes Lots 1 through 10 and lots 19 through 28 of Abita Springs Terrace, Ponchitolawa Subdivision, No. 4 South 1/2 of North West 1/4 Section 7, Township-7-South, Range-12-E, Greensburg District, St Tammany Parish, Louisiana, Ward 4, District 5 (see attachments for complete description); and

WHEREAS, the proposed annexation **is** consistent with the Annexation Agreement entered into by the Town of Abita Springs and St. Tammany Parish effective May 15, 2009; and

WHEREAS, the property requires rezoning from Parish HC-2 Highway Commercial District to Town of Abita Springs C2 - Commercial (with Limits) District which **is not** an intensification of zoning; and

WHEREAS, the property **is not** developed and the proposed annexation **would not** result in a split of the sales tax revenues, *all sales tax revenue accrues to the Town*.

THE PARISH OF ST. TAMMANY HEREBY RESOLVES to concur/not concur with the Town of Abita Springs annexation and rezoning of 1.38 acres of land more or less, which includes Lots 1 through 10 and lots 19 through 28 of Abita Springs Terrace, Ponchitolawa Subdivision No. 4 South 1/2 of North West 1/4 Section 7, Township-7-South, Range-12-E, Greensburg District, St Tammany Parish, Louisiana from Parish HC-2 Highway Commercial District to Town of Abita Springs C2 - Commercial (with Limits) District in accordance with the *May 15*, 2009 Annexation Agreement between the Parish and the Town of Abita Springs.

BE IT FURTHER RESOLVED that should this property be annexed, the St. Tammany Parish Council requires that the Town of Abita Springs review development proposals utilizing the applicable Parish Drainage Model and comply with Parish Drainage Regulations.

BE IT FURTHER RESOLVED that the St. Tammany Parish Council requires that the Town of Abita Springs require a Traffic Impact Analysis be performed and that the Parish Department of Engineering be consulted on the traffic and access impacts of any proposed development.

[REMAINDER OF PAGE INTENTIONALLY LEFT BLANK]

THIS RESOLUTION HAVING BEEN AS FOLLOWS:	SUBMITTED TO A VOTE, THE VOTE THEREON WAS
MOVED FOR ADOPTION BY:	SECONDED BY:
YEAS:	
NAYS:	
ABSTAIN:	
ABSENT:	
THIS RESOLUTION WAS DECLAR A REGULAR MEETING OF THE PARIS PRESENT AND VOTING.	ED ADOPTED ON THE <u>1</u> DAY OF <u>MARCH</u> , 2012, AT SH COUNCIL, A QUORUM OF THE MEMBERS BEING
	MARTIN W. GOULD, JR., COUNCIL CHAIRMAN
ATTEST:	
THERESA L. FORD, COUNCIL CLERK	

Annexation package checklist:		
(V	12/10/2011	1/13/2011
Annexation <u>AB2011-01</u> CAO due	e. <u>1/16/2012</u> Council	<u>2/2/21012</u>

<u>CAO Packet</u>		<u>Ordinance system</u>
Ework time stamp document	<u> </u>	
Annexation Request	<u> </u>	<del></del>
(Should include; owner reque	est,	
property description, survey,	etc.)	
Resolution		
Zoning map	$\checkmark$	
Enhancement map	<u></u>	
Aerial map		
District/ ward map		
Ework form	1	
Ework notes	<u>V</u>	<del></del>
Agenda memo		
Files Placed on admin		
Ework – CAO notification	هر ــــــــ	
Forward Resolution to MS	<u> </u>	
Ordinance/ Resolution System	m: 🕠	
Resolution	~	
All files attached		



## St. Tammany Parish

P. O. Box 628
Covington, LA 70434

Phone: (985) 898-2865 Fax: (985) 898-5238 e-mail: rthompson@stpgov.org Kevin Davis Parish President

December 13, 2011

Please be advised that we have received the Annexation Request listed below.

City of Abita Springs, submitted this annexation request on 12/9/2011. The GIS and the parish reference number is AB2012-01.

AB2012-01: STP Department notes:

Date	Department	Originator	Note
12/16/2011	Engineering	D Zechenelly	This parcel is within the boundaries of Drainage District # 5 and drainage plans for the development of this parcel must be submitted to and approved by the drainage engineer for the district. The drainage from this lot must be prevented from impacting the residential area to the rear of this development. The petitioner should also be aware that a LADOTD driveway permit is required for the development of this property. The Dept. of Engineering has no objections to this annexation provided the above comments are addressed and all St. Tammany Parish Drainage and Traffic ordinances are followed.
12/13/2011	Planning	S Fontenot	The proposal DOES NOT comply with Louisiana Revised Statutes relative to annexation as there is no evidence of the property being contiguous with the existing Town of Abita Springs.  The proposal is consistent with the Growth Management Agreements with the Town of Abita Springs as it is located within Priority Area 1.  The proposed zoning is not an intensification of the existing parish zoning designation.
12/13/2011	ENV	T Brown	No DES issues.
12/13/2011	PW	J Lobrano	No Public Works Issues
12/16/2011	DM	B Thompson	Request packet did not include proof of ownership documentation (typically assessor records).  Informed Town of Abita of discrepancy on 12/9.  See ework "attached files for notification email.
12/16/2011	DM	B Thompson	Have not received ownership documentation from town of abita springs



	1212	Annexation		ar	al del lel dans l'Augus (1951), and to deliver a less and the deliverable of the	r ister kval svanska atsiste av a tiska a satta			117839900000000000000000000000000000000000	au , na 20 au an 20 au a	re sourceau - y va varre ve ea arr vaeve ve .	000,000,000,000,000				
:	City:	Abita Springs		Cit	ty Case No: Proc	essing: wtg	on co	our S	taff Refere	nce A	B2012-01					
Notification Date:		12/9/2011		Dead Line	12/19/2011		Prio	rity 1								
Ow	vner:	Father's Property	, LLC				Ward	4	Counc Distric		5	М				
Loca	ition:	Lots 1 through 1 Abita Springs Te	rrace, Pon	chitolawa	Subdivision	Parish Zoning		HC-2 Highway Commercial								
		No. 4 South 1/2 Township - 7-So District, St Tamn	uth, Rang	e - 12- E, (	Greensburg	City Zoning	<b>j</b> :	C2 - Commercial (with Limits)								
		District, St. Turrin	nany rans	m, codisian		Subdiv	ision:	Ponch	itolawa							
Existing		undeveloped					Devel	oped Intensification Concur w/ Ci								
Use:	Size:	1.38 Acres	w 1 / 100 mm 1 / 100 m			Popul		90.4890.4790.08900		Concur:						
	STR:	Sect 7, T-7-S, R-	-12-E			Annex St	tatus:	wtg o	n council	Sales Tax:	5					
	Cit	ty Actions						Coun	cil Actio	ons						
Ordinance	•	Constitution of the American Constitution (Constitution)	City	y Date:	[FP]	Resol	ution:			Cound Date:	<del></del>	0				

## Town of Abita Springs, La.

TOWN CLERK
SECRETARY-TREASURER
TAX COLLECTOR
JENNIFER B. OALMANN
ADMINISTRATIVE ASSISTANT
DONNA KILPATRICK
CLERK OF COURT
KATHY ARMAND
ATTORNEY
EDWARD DEANO
BUILDING INSPECTOR
DAVID CHATELAIN
PUBLIC WORKS DIRECTOR
JOHNNY CLAY

SHELLY KING



LOUIS FITZMORRIS

DEC 0 9 2011

RECEIVED

ALDERMEN
GREG LEMONS

SHERI SABLE CAMPBELL TROY DUGAS PATRICIA FLAD EDMISTON PAT PATTERSON

UTILITY CLERKS
DEBRA MACLEAN
LINDA MEEKER

PLANNING & ZONING DIRECTOR
CINDY CHATELAIN

COUNCIL CLERK
KIMBERLY BYRD

November 7, 2011

Councilman Al Hamauei St. Tammany Parish P. O. Box 628 Covington, LA 70434 Councilman Marty Gould St. Tammany Parish P. O. Box 628 Covington, LA 70434 Mr. Robert Thompson Special Revenue Manager St. Tammany Parish P. O. Box 628 Covington, LA 70434

RE: Request from The Father's Property, LLC, owner of Lots 1-10 and 19-28 of Abita Springs Terrace, Ponchitolawa Subdivision No. 4 S.1/2 of N.W. ¼ of Section 7, T.7S, R.12E., Greensburg Dist., LA

Dear Gentlemen.

Mr. Adrain Leblanc representative of The Father's Property, LLC requested that the Town of Abita Springs annex Lot's 1 thru 10 and Lot's 19 thru 28 of Abita Springs Terrace, Ponchitolawa Subdivision No. 4 S.1/2 of N.W. ¼ of Section 7, T.7S, R.12E., Greensburg Dist., LA into the corporate limits. The current zoning is C2. It went before the Abita Springs Planning and Zoning Commission for recommendation to the Mayor and Council for annexation at the Planning and Zoning Meeting on October 26<sup>th</sup>, 2011. It is due to be introduced at the December 20<sup>th</sup>, 2011 Town Council Meeting with consideration by the Mayor and Board of Aldermen at the January 17<sup>th</sup>, 2011 Town Council Meeting.

Please advise if this time table meets with your approval.

ennger Oalmann

Please do not hesitate to contact our office at 985-892-0711 if you need any additional information.

Respectfully,

Jennifer Oalmann Town Clerk

JO/dk

P. O. BOX 461 • ABITA SPRINGS, LA 70420 • PHONE (985) 892-0711

Cc: Louis Fitzmorris, Mayor – Town of Abita Springs Edward Deano, Town Attorney – Town of Abita Springs Abita Springs Town Council Adrain Leblanc – The Father's Property, LLC (Car Medics)

ST TAM PAR – THE FATHERS PROPERTY – CAR MEDICS ANNEX REQUEST 11-07-2011

# Town of Abita Springs, La.

JENNIFER B. OALMANN

ADMINISTRATIVE ASSISTANT DONNA KILPATRICK

CLERK OF COURT KATHY ARMAND

ATTORNEY
EDWARD DEANO

BUILDING INSPECTOR
DAVID CHATELAIN

PUBLIC WORKS DIRECTOR
JOHNNY CLAY

PUBLIC WORKS ASSISTANT SHELLY KING



MAYOR LOUIS FITZMORRIS **GREG LEMONS** (MAYOR PRO-TEM)

SHERI SABLE CAMPBELL TROY DUGAS PATRICIA FLAD EDMISTON PAT PATTERSON

> UTILITY CLERKS DEBRA MACLEAN LINDA MEEKER

PLANNING & ZONING DIRECTOR CINDY CHATELAIN

KIMBERLY BYRD

**NOVEMBER 2, 2011** 

ALDERMEN,

AT AN ADVERTISED PUBLIC HEARING HELD ON OCTOBER 26, 2011 THE PLANNING & ZONING COMMISSION REVIEWED A REQUEST FROM MR. LEBLANC TO ANNEX HIS PROPERTY FRONTING ON HWY 59, INTO THE CORP. LIMITS OF ABITA SPRINGS.

THE FATHER'S PROPERTY, LLC, OWNERS OF LOTS 1-10 AND 19-28 OF ABITA SPRINGS TERRACE, PONCHITOLAWA SUBDIVISION NO. 4 S.1/2 OF N.W. ¼ OF SECTION 7, T.7S., R.12E., GREENSBURG DIST., LA. HAVE PETETIONED THE COMMISSION FOR A RECOMMENDATION TO BE ANNEXED INTO ABITA SPRINGS CORP. LIMITS. THE COMPANY'S INTENT IS TO CONSTRUCT AND OPERATE THEIR CAR CARE BUSINESS AT THIS LOCATION. (CURRENT ZONING IS C-2)

HEAD COMMISSIONER, JIM ROBERTSON, WOULD ALSO LIKE TO INCLUDE ALL OF THE PROPERTIES BETWEEN OUR CURRENT BOUNDRIES AND THIS PARCEL OF LAND IN THIS RECOMMENDATION. ALL COMMISSIONERS WERE IN AGREEMENT.

OFFICIALLY, THE PLANNING & ZONING COMMISSION "RECOMMENDS" THAT THE TOWN COUNCIL CONSIDER THE REQUEST MADE BY MR. LEBLANC TO BE ANNEXED INTO THE TOWN OF ABITA SPRINGS AND BE ZONED "C-2". PLEASE REVIEW THIS MATTER AT YOUR NEXT TOWN COUNCIL MEETING.

ON BEHALF OF THE PLANNING & ZONING COMMISSION,

CINDY CHATELAIN

**PLANNING & ZONING DIRECTOR** 

## The Father's Property, LLC 21416 B Casril Drive Mandeville, Louisiana 70471

October 13, 2011

Louis Fitzmorris, Mayor
Town of Abita Springs
P. O. Box 461
22161 Level Street
Abita Springs, Louisiana 70420

RE: Annexing of Lots 1-10 and 19-28 of the Abita Springs Terrace

Dear Mayor Fitzmorris,

The Father's Property, LLC is making preparations to begin construction on a new commercial building on the above referenced lots. Please accept this letter as our request to annex lots #1-10 and #19-28 of the Abita Springs Terrace into the city limits of Abita Springs. The property is currently zoned C-2.

Please know that we are excited and look forward to working with you through this process.

Sincerely,

Adrian P. LeBland

Owner

The Father's Property, LLC

# "ABITA SPRINGS TERRACE

PONCHITOLAWA SUBDIVISION NO. 4

S. 1/2, OF N.W. 1/4, OF SECTION 7, T.78., R.12E., GREENSBURG DIST., LA.

8	= ! =	=	: 2	;	• !	-	9.	-	-	-	-		-8		8 =	≂ ¦	= }	8 ¦	• {	-	~ {	•	•	•	-	. <u>L</u>	8	R=	=	a	=	5	-	•	4 J.	• {	- {	-∤	- {	<b>~</b> ÷	B
-	+	+	+	+	<u>-</u>	-	-	<u>k</u> .	Ļ	╀	╀	╀	Н	1	-	$\dashv$	-	$\dashv$	-	ᅻ	6	+	+	$\dashv$	$\dashv$	+	-	-	-	_		-		-	*	-	-	-	-	4	4
6	, i			į	•	3	8		ļ,	15	2		28		B z			=	*	= }	8	2	2	:	=		R	80	1 28	=			8	-	ا :	<u>.</u>	, i	1 1		u.\	B
l,	مله	1	1	1			L.	Ŀ	1.	L.	L	<u>.</u>	أسأ		امر	L.	$\Box$		L	_l		L		J		يا		L	L.	l.	L.	L.									30
Ĭ.	31"	7	,,		31		E	,-	1-	T -		<del>-</del>	1=1		=1				-7	<del></del>	- 7	-		-		_	<b>E</b>	Ľ×	η-	-	,			37.							3
6	_; ='=	; !=		į	• •		J.	Ļ	_		!		-8	١	B =	_ ]	_	: **	. i			. !	. !			. [				ļ	]_			i	إ	_ j			₩,	P 4	- 8
ſ	i	1	i	1	į	_		Ĺ	i	į	Į	;		읡			-	۱		١	_i	1			1	İ	× ×		Ϊ-	 1		1	ļ			i					1
	-	ī	T	i			<u> </u>	10	i	Τ	<u> </u>	-	8 8	3				٦			7	i	ī		Ī	i	8 7 7 7 7 8		1	İ	1	Ţ	1		•	-	_			!	٦
B.	r i		٠ j=	3 }	=	3	8	122	ï	្នុំង	2	i a	(MB	m	8.2	3		7	•		8	2 i	» i	ů í	* ;	r þ	8	g	ř	=	=	3	g:	2	'n	۳,	T :	2	Z.	# 1	28
Ų	٠!	1.	1	닊	A N	n 1	Ļ	iLi	÷	سا	1	L	186	1		لسا		اــا	اــا	ٺ	لــ	لبد			_ !	لم	<u> </u>	×	حك	٠.	Ĺ.	نما	L,	ييا		u	ا		•	٤	×.
ř		1	<del></del>	7			;	T	Ť	T	Т	T	10		10							7	7	-	ή-	٠,	70	-	٠.	T-	T	Τ-	, ,	YE	٠.,		-	-	•	-	-
A	6.; 4	=	1	Ļ	• •	-		•	<i>i</i> .		ŀ.		1-8	l	1	2	= .	8	-	•	٠. إ	•	• !		{	<u></u> ¦	g	8		ļ=	=	8			4						- B
L	+	1	1	4	_;			<u>.</u>	-	4	1	$\downarrow$	Ц						_		=	_		_			1	L	i	Ĺ	L		<u> </u>	Ŀ						i	
ļ	I .	1.	. !.	.\	1 x 1			i.	١.	10	١,	g	. ME	-				_		_ i	!	_ :				_ [			1	<u>;</u> _		:_							_		
ſ		•	֓֓֓֓֓֓֓֓֓֓֓֓֓֓֓֓֓֓֓֓֓֓֓֓֓֓֓֓֓֓֓֓֓֓֓֓֓	١			8	12	1"		;				2		•	=	-	•	6	= ;	×	Ċ,	* 1	R E	4	8	3. 2	17	15	'3 	18	=	2	3	7	B	ж !		≅ 8
K	<b>K</b> L	<u></u>	ىلبە	-1	لبد ز	B	IT.	Å.		هدا.	ه.ا		تعد	1		Le	لعا			لبصا	-	- 1	ات	•	لئا	ب	X)	Ŀ	٠١-	٠.	1-	1=	١-	AY	<u>.</u>	۰	-	اا	<u> </u>	Ŀ	24
7		Ţ	Ţ	1	•		Γ	Γ	Τ	T	Т	Т	٦		36		П									;	-	r	1	T	T	T	T	T		,					×
1	=	P E	= 8	จ	•	•	~	•	1	-	┧.	N	1-8		₹ =	<b>5</b>	= ;	8		•	4	•	•	•	-	•	- 8	8:	= 1 =	2	=	'n	·	-	-4 1					*	- B
T		1		اِ	-	L.	J_	\$	4	i.	_نـ	-	-		_	ļ_			_		=	_		_		-	4	L	1	i.	$\perp$	1_	-		.,		<u></u>	L	L		
Ì									_	_		4	N E	_	ķ :	2	× 5	7 F	z ž	3.5	×	1 cs.	Ξ:	<b>,</b>			8	6	_ _			: !_	: 	ŭ	_	i_				į.	
1	·~ Ł	٠.,					c									_					R	I				• (			ı	ı	ı	1				1	1	1	1		: 1
I			_	شه	=	شد	<b>.</b>		M,	_ {	9	o								j	_	*=:			_	_			دله	F	IR	ST	1.5.	1	۰	ــــــــــــــــــــــــــــــــــــــ	ST.	•	Ŀ.		벌
-				,,				•		•	~		٠	٠.	_	<b>.</b>				f		_					1			8	L		3	- [	7			Γ,	Г		
7	377	7	•	<u> </u>	9														_	+	<u></u> -		_			R	A I							- [		-		-			- 1
ř	F	IR	<u>st</u>	~	3	Ι.	7	_	7	7	7	Ţ	1							ķ			-	•	٠.	-	-	L. /	40	A	D										
9	1	ļ	4	į			ļ	ļ	j	!	Į¥ R		,	:1.5	[]		i-	10	4		*. II	· W.												L,							
	8 1	ŗ!,	4 :	<b>x</b> :	Ħ	¥	Ľ	_		8			1.5		۴.	£		*		<u> </u>	3		<b>E</b> 1.	-					P								•	-			4
ľ	. T.	ij,	. ; K : :	, ,	<b>E</b> 1		۱ ه پخ	7	ij		j,		, Ka		× =									-	<u> </u>		];	T	<u>`</u>		-										
Ī.	, i	1	<u>.</u>	ڶ			L	Ĺ	يُ	L	Ľ	٠	ايد		2	Ĺ					8		7 1	₽,	2	7	Rd	F.	4 Z			X	5-7		, K.	. جد ہ					
	Ļi.		лÌ.					ND			٠	"i.,	رزلا	Ι,	į	ł	i	i	I	i			i	•••			. :	:	. ī		••••		i	• • • •		• • • •		٠.		• • •	7
ř		7	i	•	_	1	T	7	T	Ŧ		7	12	ľ	×	1	1	,	-	•	7						æ	ŗ	o:	T		Ţ	9 Ť.	1					<del>-</del>		2
		<b>5</b> · 1		Ľ:	4	×		. 3			Į,	8	28		80	R	;= ·			•	٠,	•	-			₩,	- 8	8	z . £	i ·	• =	. 8			-	-			, P.		-8
				. !	١	i 	Ł	Ė	i		نـ	<u>:</u>	<u> </u>		L.		Ţ	L .	٠ _	1					٠.,			1								n	l				
L	. i.	.:.		_	i_	_	اً			. ; .	١.	. i.			L	Ĺ	!	L		<u> </u>		_ 1	į ;								_						· 	: .	;		.
ľ	2,1	ı,		٠ !	5	ĺ	į	ï	1	1	1	i i	38		R.	1	• 55.1 1				В	-	.≂∙	Ξ,	Z:	7	Kg	P	<b>*• 3</b>	 	•		.• g			' E	· Z		· #	· 3·	28
Į	×لـ				ہما	i.	L DN	L E		ىل	.ن.	ىلد	عدا	ļ	120	Le.	ه.ال	٠	٠.	L_	نحا		سا	L.	٠.	نسا	لع	L	سنع	مل		مل	· A	YE.	٠.	٠.			<u>.</u>	Ŀ	يدا
1	30 :	• 1	ŦŢ	•	-	! *			-		-		30	1	1	T	•	1	***		:			<del>,</del>	1-2-	7	-	ſ	ia					<del></del>	ì				•	;	30
Ì	3.1	¥•:		¥ ·	*	·¥	Ò	1- )		3	•	4	(·#8	١.,	Pa	İ	į±,	8	•	•	· ~ • ·			*			-6	co la	I.	• • ‡	•=	. 8		-	. 4	• •		• •		, PS	- g
-	-÷	-:	į	•	١		×	Ė	-	•	•	į.		E	: -	-	-	<del>-</del>	<b></b>	-	· #3	;	7 1 ·			:		STREET				4	į		١.	4	;			١	
١,	(x)	J	<u>,</u> j	3 '		. 3	į		21	<b>5 · 1</b>	1 '	g . s	1	ļ	įķ,	: :'\$	1,8	. =	· ¥		· H ·	<u>*</u>		*		<b>20</b>	28	Ξ,	n. 1			=		· <u>!!</u>		. <sub>B</sub>	, š	• 11	. 1	· <u>m</u>	: :
ļ	1	1			:	Ţ	!	i	:		•	1	, 2 8	1	1	:	į	_			-		; -	-	•	! -	• 1	٢		₹.	•	1	. •	i <sup>-</sup>	1"	_	•	-	•	7	:


## ST. TAMMANY PARISH COUNCIL

## RESOLUTION

RESOLUTION COUNCIL SERIES NO
COUNCIL SPONSOR: PROVIDED BY: CAO
RESOLUTION TO CONCUR/NOT CONCUR WITH THE TOWN OF ABITA SPRINGS ANNEXATION AND REZONING OF 1.38 ACRES OF LAND MORE OR LESS FROM PARISH HC-2 HIGHWAY COMMERCIAL DISTRICT TO TOWN OF ABITA SPRINGS C2 - COMMERCIAL (WITH LIMITS) DISTRICT. WHICH PROPERTY IS LOCATED LOTS 1 THROUGH 10 AND LOTS 19 THROUGH 28 OF ABITA SPRINGS TERRACE, PONCHITOLAWA SUBDIVISION NO. 4 SOUTH 1/2 OF NORTH WEST 1/4 SECTION 7, TOWNSHIP - 7-SOUTH, RANGE - 12- E, GREENSBURG DISTRICT, ST TAMMANY PARISH, LOUISIANA, WARD 4, DISTRICT 5.
WHEREAS, the Town of Abita Springs is contemplating annexation of 1.38 acres of land more or less owned by Father's Property, LLC, which includes Lots 1 through 10 and lots 19 through 28 of Abita Springs Terrace, Ponchitolawa Subdivision No. 4 South 1/2 of North West 1/4 Section 7, Township - 7-South, Range - 12- E, Greensburg District, St Tammany Parish, Louisiana, Ward 4, District 5 (see attachments for complete description); and
WHEREAS, the proposed annexation is consistent with the Annexation Agreement entered into by the Town of Abita Springs and St. Tammany Parish effective May 15, 2009; and
WHEREAS, the property requires rezoning from Parish HC-2 Highway Commercial District to Town of Abita Springs C2 - Commercial (with Limits) District which is <b>not</b> an intensification of zoning; and
WHEREAS, the property is not developed and the proposed annexation would not result in a split of the sales tax revenues, all sales tax revenue accrues to the Town.
THE PARISH OF ST. TAMMANY HEREBY RESOLVES to Concur/Not Concur with the Town of Abita Springs annexation and rezoning of 1.38 acres of land more or less, which includes Lots 1 through 10 and lots 19 through 28 of Abita Springs Terrace, Ponchitolawa Subdivision No. 4 South 1/2 of North West 1/4 Section 7, Township - 7-South, Range - 12- E, Greensburg District, St Tammany Parish, Louisiana from Parish HC-2 Highway Commercial District to Town of Abita Springs C2 - Commercial (with Limits) District in accordance with the May 15, 2009 Annexation Agreement between the Parish and the Town of Abita Springs.
BE IT FURTHER RESOLVED that should this property be annexed, the St. Tammany Parish Council requires that the Town of Abita Springs review development proposals utilizing the applicable Parish Drainage Model and comply with Parish Drainage Regulations.
BE IT FURTHER RESOLVED that the St. Tammany Parish Council requires that the Town of Abita Springs require a Traffic Impact Analysis be performed and that the Parish Department of Engineering be consulted on the traffic and access impacts of any proposed development.
THIS RESOLUTION HAVING BEEN SUBMITTED TO A VOTE, THE VOTE THEREON WAS AS FOLLOWS:
MOVED FOR ADOPTION BY, SECONDED BY
YEAS:
NAYS:
ABSTAIN:
ABSENT:
THIS RESOLUTION WAS DECLARED ADOPTED ON THE DAY OF, 2011, AT A REGULAR MEETING OF THE PARISH COUNCIL, A QUORUM OF THE MEMBERS BEING PRESENT AND VOTING.
MARTIN W. GOULD, JR., COUNCIL CHAIRMAN
ATTEST:

THERESA FORD, CLERK OF COUNCIL (AB2012-01)







# Abita Springs Annexation AB2012-01

Streams Streets Major Roads Sections Township/Range AB2012-01 Abita Springs



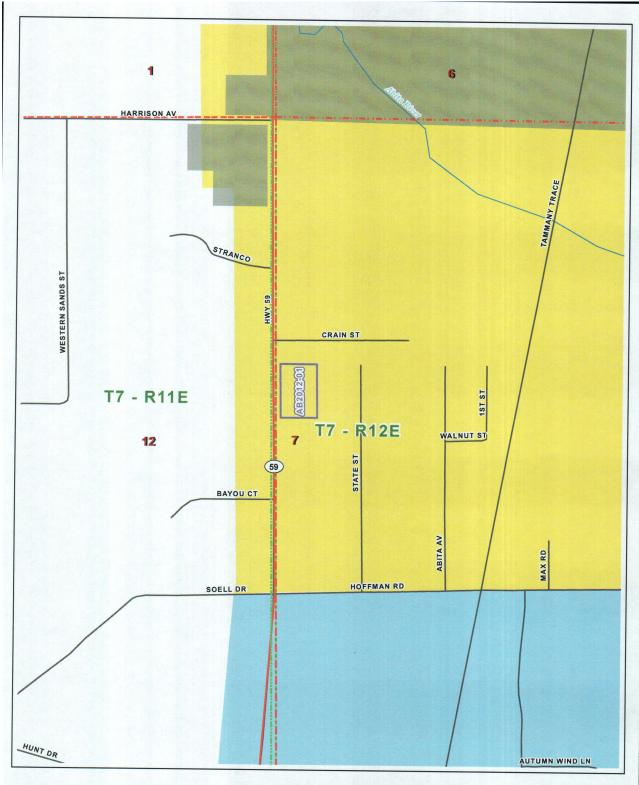
St. Tammany Parish Government P.O. Box 628 Covington, LA 70434

This map was produced by St. Tammany Parish Information Services.

Note: This map is for planning purposes only. It is not a legally recorded plan, survey, official tax map or engineering schematic, and it is not intended to be used as such.

Map layers were created from different sources at different scales, and the actual or relative geographiposition of any feature is only as accurate as the source information.

Copyright (c) 2012. St. Tammany Parish, Louisiana. All rights Reserved.



# Abita Springs Annexation AB2012-01



St. Tammany Parish Government P.O. Box 628 Covington, LA 70434



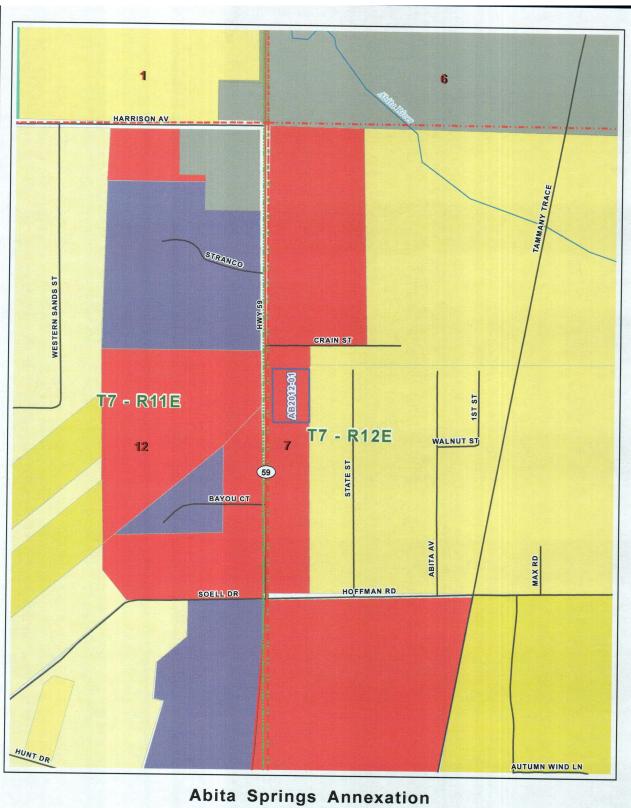
0 250 500 Feet

This map was produced by St. Tammany Parish Information Services.

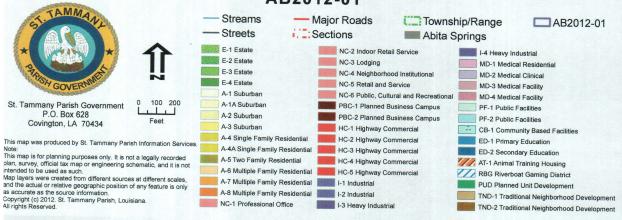
Note: This map is for planning purposes only. It is not a legally recorded plan, survey, official tax map or engineering schematic, and it is not intended to be used as such.

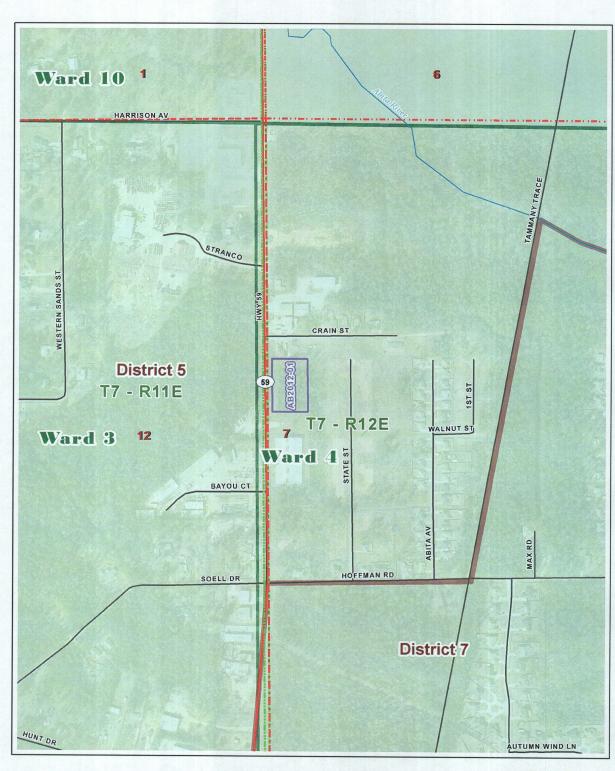
Map layers were created from different sources at different scales, and the actual or relative geographic position of any feature is only as accurate as the source information.

Copyright (c) 2012. St. Tammany Parish, Louisiana. All rights Reserved.











## Abita Springs Annexation AB2012-01





St. Tammany Parish Government P.O. Box 628 Covington, LA 70434

This map was produced by St. Tammany Parish Information Services.

Note: This map is for planning purposes only. It is not a legally recorded plan, survey, official tax map or engineering schematic, and it is not intended to be used as such.

Map layers were created from different sources at different scales, and the actual or relative geographic position of any feature is only as accurate as the source information.

Copyright (c) 2012. St. Tammany Parish, Louisiana.

All rights Reserved.